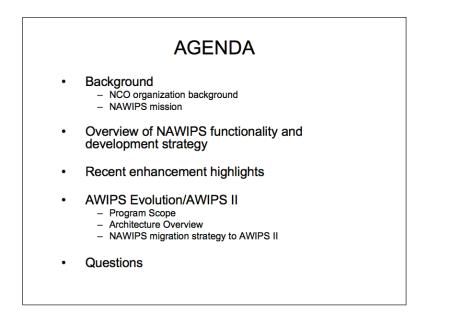
NAWIPS Status and Plans

Steve S. Schotz

Abstract

The National Centers for Environmental Prediction, National Centers Advanced Weather Interactive Processing System (NAWIPS) is the primary forecaster tool used at the NCEP centers. The purpose of this talk is to summarize NAWIPS functionality and development strategy and to discuss recent functionality additions. In addition, the AWIPS-2 program will be discussed along with the NAWIPS migration strategy to the AWIPS-2 environment.







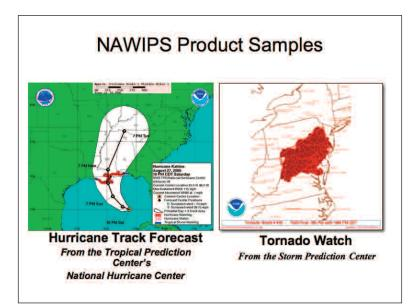
NAWIPS Key Attributes

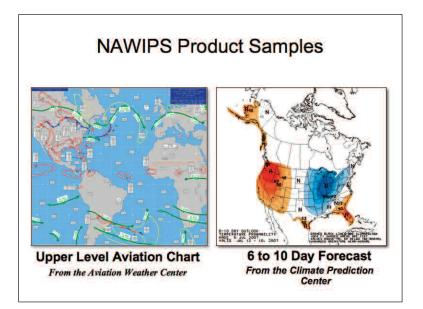
NAWIPS Software:


Ingests, performs calculations on and displays meteorological observational and model data

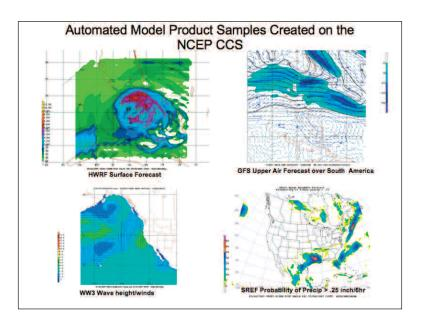
- Operates on the full spectrum of geographic and temporal scales
- Is adaptable, allowing for the introduction of new data, products and functional improvements
- Has the flexibility to support a diverse user base
 NCEP Centers (AWC, CPC, HPC, NHC, OPC, SPC)

 - Automated products on the NCEP super computer
 - NWS Alaska, Pacific, & River Forecast Centers
 - UCAR-Unidata (~200 universities)
 - Government labs
- Is used to create a diverse set of forecast products





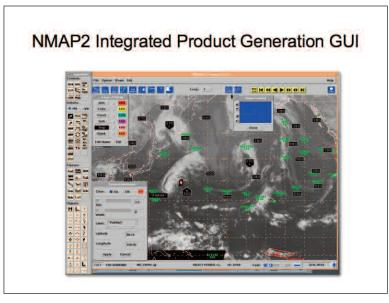




NAWIPS Key Attributes- Continued

- Integrated Product Generation
 - Creation/Editing of graphical products overlaid on meteorological data displays
- Critical requirements:
 - Drawing and editing tools using meteorological objects, e.g., fronts, weather symbols, etc.

 - Graphical objects navigated to account for multiple product sectors and projections, wind rotation, ... Facility to import first guess fields, e.g., model fields and other centers' graphical products _
 - Product formatting to support GIF, TIFF, PostScript, GRIB, BUFR, text ...
 - Product layering to support multi-component or multi-time concurrent editing
 - Object grouping



NAWIPS Development Strategy

- Address multiple requirements with generic functionality
- Support multiple platforms: Unix (HPUX, AIX), • Linux, single or multi-monitor workstations
- Use an evolutionary development strategy - Build in small frequent increments, guarterly release cycle
 - Refine requirements based upon forecaster feedback

NAWIPS Enhancement Motivations

- Products new/enhanced/more consistent
- Forecast process
 - New science
 - New data types
 - New or enhanced techniques
 - Increase efficiency
 - Add or enhance interactive display and product generation tools
 - Automate process components

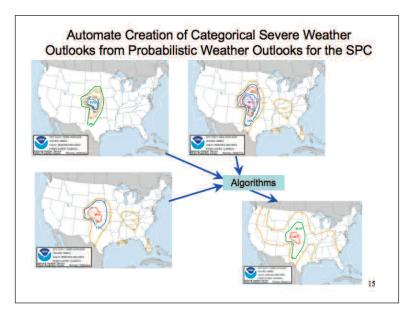
Automate Creation of Categorical Severe Weather Outlooks

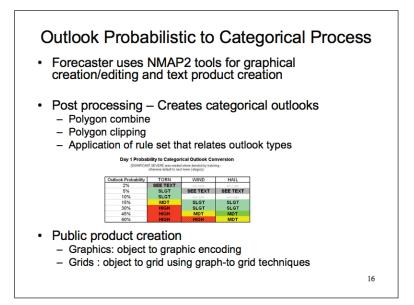
Description:

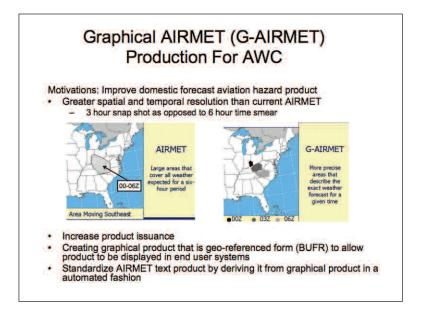
 Automatically create categorical outlook from probabilistic products

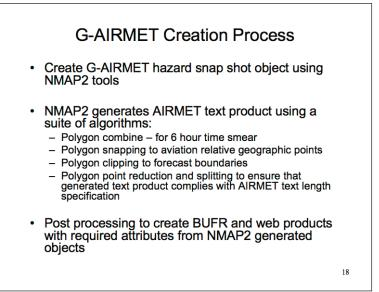
Motivations:

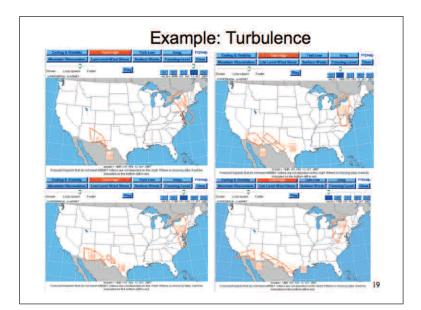
- Improve consistency among related outlook products
- Increase forecaster efficiency to allow forecaster more time to create new products











NAWIPS Ensemble Calculation Capabilities

Motivation

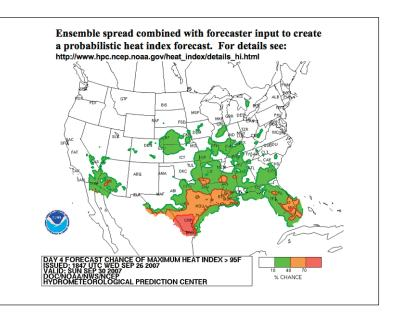
- Improve use of ensemble derived products to support forecast process
- Requirements for probabilistic based products

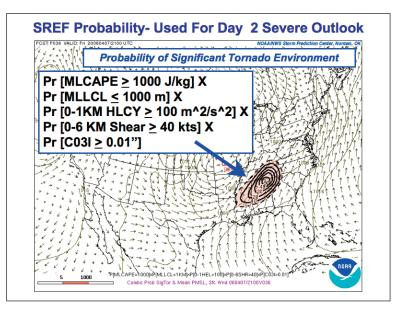
Key Attributes •

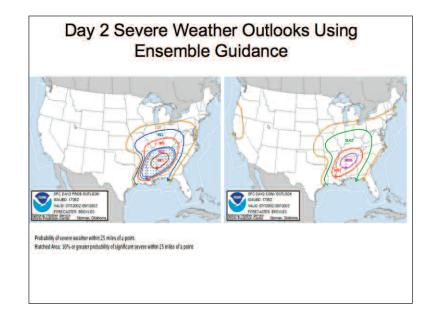
- Ensemble calculations can operate on any of available grid diagnostics
- User specified ensemble members and/or deterministic models can be used in calculations
- Calculations can be performed on super-computer or workstation environment

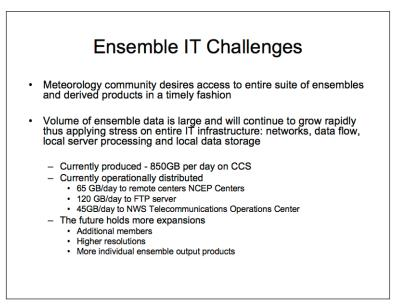
Current ensemble functions •

- Average, weighted average, spread of scalar and vector diagnostics
- Min/max/mode/percentile/range of scalar diagnostic
 Multivariate probability function of scalar diagnostics









Ensemble IT Potential Options

- Centrally created products versus locally created products •
 - Advantage Alleviates distribution issues by not distributing all data _ Disadvantage - less flexibility for center and end-users to create event based ensemble products
- Develop "smart push smart pull" data delivery systems
 - "Smart" Capability to subset and distribute by parameter, space, time, ensemble member
 - NOAA Operational Model Archive and Distribution System (NOMADS)
 Advantage will partially satisfy end -user requirements in near term Initial Operational Capability FY08
 - Disadvantage Internal data flows, and server capacity limitations; Timeliness currently not sufficient to meet NCEP center forecaster requirements
 - Develop NWS enterprise solution AWIPS II evolution initiative
 Implements a discovery service within the AWIPS II Service Orientated Architecture
 (SOA)
 Alterna servers to the servers of the servers

 - Allows access to data not available locally Schedule Final Operational Capability FY 2012

AWIPS Evolution Scope

AWIPS Evolution (FY2005 - FY2014)

•

- A long-term project which delivers a modern, robust software infrastructure that provides the foundation for future system level enhancements for the entire NWS enterprise
- AWIPS II Migration of WFO/RFC AWIPS (FY2007-FY2009)
- Implements a modern Services Oriented Architecture (SOA) infrastructure
 First output of AWIPS Evolution and provides the foundation for all subsequent improvements _
- AWIPS II Extended Creation of a seamless weather enterprise spanning NWS operations (FY2009-FY2010)
 - Migration of NAWIPS into the AWIPS II SOA
- AWIPS II enterprise enhancements (FY2009 FY2014) Data delivery enhancements "Smart push-smart pull" data access
- Integrated visual collaboration
- Visualization enhancements
- Information generation enhancements

AWIPS II Architecture Overview

•	Created	by	Raytheon
---	---------	----	----------

- Consists of AWIPS Consists of AWIPS Development Environment (ADE) and the Common AWIPS Visualization Environment (CAVE)
- Service Oriented Architectu (SOA)
- · Primarily Java based
- Integrates many Open Sour Projects

	ANT	ADE build scripting	
	JAVA	ADE Java virtual machine	
	postgresSQL	RDBMS for metadata	
re	Jibx	Java Object to XML mapping	
	Jython	Python scripting in Java	
	Jhdf5	Java API to HDF5	
	Hibernate 3	Relational to object mapping	
	Geotools	GIS libraries and tools	
	Antir	Language grammar parser	
	Xfire	Collaborator server	
	Eclipse RCP	Visualization framework	
	Jogl	Open GL Java API for CAVE	
ce	Batik	SVG tool library	
	Activemq	ADE Java Messaging Service	
	Mule ESB	ADE Enterprise Service Bus	

NAWIPS Migration Strategy

- FY-08
 - Familiarize NAWIPS staff with AWIPS II Technology
 - · SOA and Java Training
 - Participation in AWIPS II SOA testing
 - · Develop prototype applications in AWIPS II environment
 - Develop NAWIPS migration plan
- FY-09 and FY-10
 - Migrate NAWIPS functionality to AWIPS II SOA