

Delivering Met to the Military User





Andy Kirkman

Met Office Defence Business Manager

ECMWF MOS Workshop - November 2007

Delivering Met to the Military User



This Presentation Will Cover:

- Met Office Defence Services
 How the Met Office supports military decision makers.
- Changes in Defence Requirements How will the needs of the defence user evolve.
- The Met Office Response
 Plans for a new way to exploit and deliver
 Met information.











Links to Defence:

- The UK National Met Service founded in 1854.
- Part of the UK Ministry of Defence part of the Air Ministry since 1919.
- A Trading Fund owned by the Secretary of State for Defence.
- Employs over 1,600 people 300 in Defence.
- Vision:

"Making our forecasts essential to everyone, every day"







Main Customers & Services:


Services to Government

- Public Weather Service (PWS)
- Defence
- Climate Research
- Civil Sector Services (CSS)

Services to Business

- Transport (Road, Rail, Marine, Civil Aviation)
- Utilities
- Media
- Retail
- Legal
- Consulting















Defence Service Types:

- Forecast Services:
 - Forecasts, One-to-One briefings, Advice and Guidance
 - UK and Overseas stations, MMU
 - Includes data, infrastructure, systems, staff
- Data:
 - Raw NWP, Guidance and Products.
- Research & Development:
 - Defence-specific techniques and technologies.
 - Capability development
 - Pull-through to operational services
 - Defence Climate Research Programme






The Mobile Met Unit (MMU):

In theatre support to defence:

- MMU:
 - Met Office civilian staff;
 - First RAF Sponsored reserve unit.
 - Some 60 staff
- Deployments:
 - Iraq (Basra);
 - Afghanistan (Kabul, Helmand);
 - Multiple exercises
- Direct contact with tactical users of military Met.







Changes in Defence



Key Drivers for Change:

- Doctrine The Way Wars are Fought Rapid Response, effects based, coalition.
- NEC Network Enabled Capability
 Rapid analysis, dissemination and exploitation of information utilising common networks.
- REP Recognised Environmental Picture Providing a common context for decision-making at all levels:
 - Political / Strategic
 - Operational
 - Tactical





Support for Decision Making



The Value of a Weather Forecast:

- Information, however accurate, has no intrinsic value...
- ...unless it can be used to make decisions that benefit the end user.

Or put another way...

"You don't get points for predicting rain. You get points for building Arks."

Lou Gerstner (Former CEO of IBM)

Support for Decision Making




Meteorological relevance to military activities:

Personnel

Weapons

Equipment

Sensors



Dust Forecasting

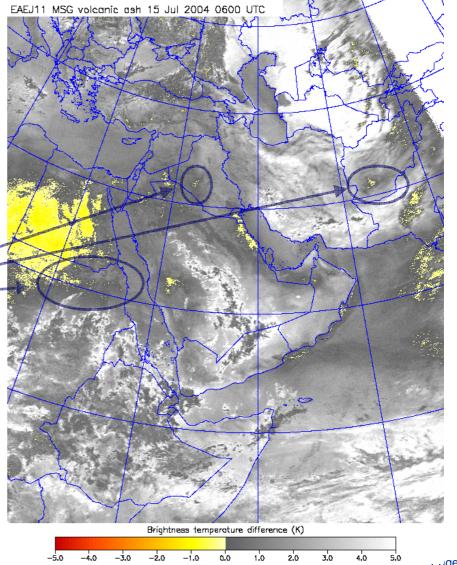


Dust Monitoring by Satellite:



Dust Plumes

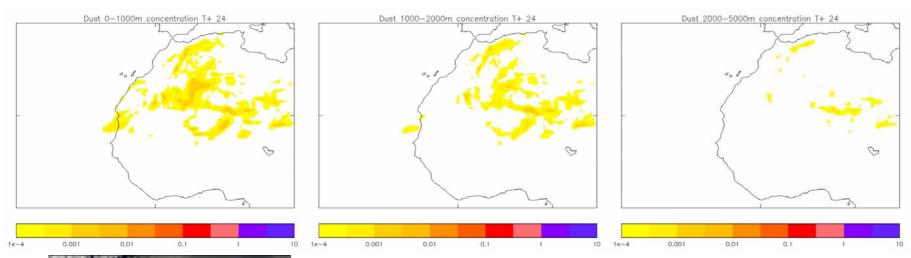




Dust Forecasting



Forecasting Dust Storms:





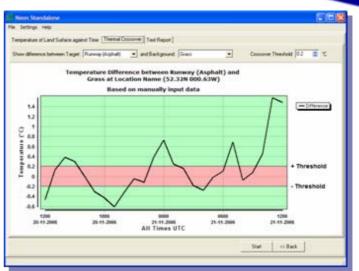


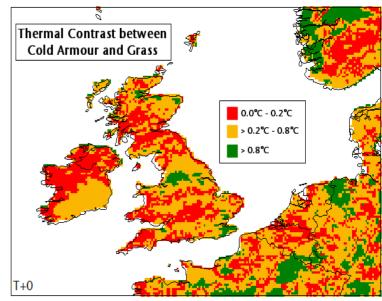
Military Decision Support Tools



Forecasting Sensor Performance:







Heat Stress Forecasting



Forecasting the Impact of Weather on the Human Body:



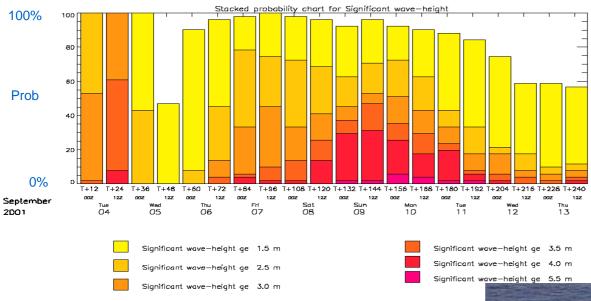


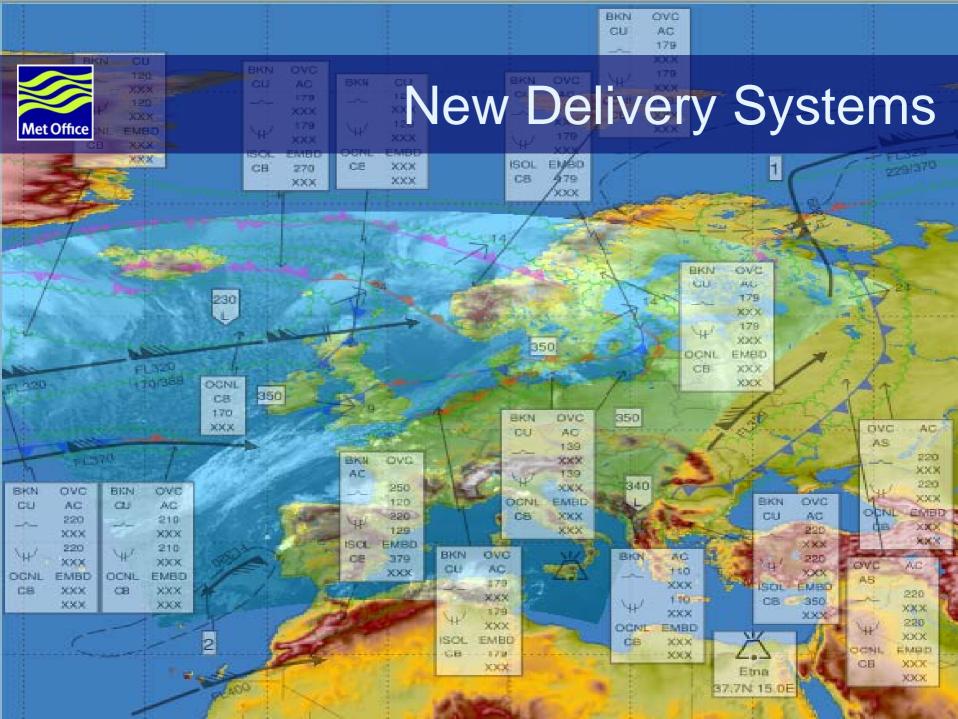


Probabilistic Products



Significant Wave Height:





The Point of Use



Delivering Met Data to Users and Systems:

Subject Matter Expert

Expert interpretation for the educated user

Planning Applications

Data & products to improve situational awareness and plan missions

Direct Data Ingestion

Data direct to weapons or systems



Met Office Technology Projects



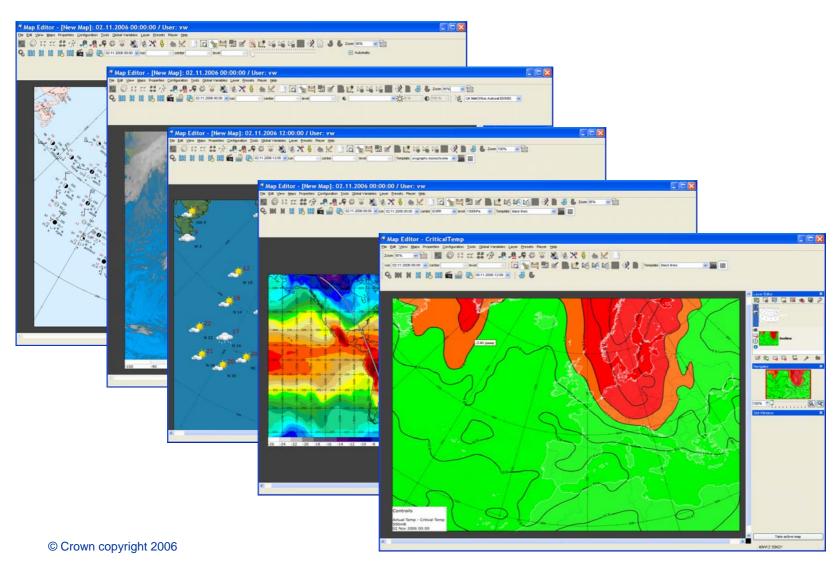
Future Product Generation and Delivery:

- SWIFT New Forecaster Workstation
 Expert interpretation of Met Data and Production
- MOMIDS Met Display System
 Met Information for the Aviation user
- JEDDS Met Information and Web Services
 Development of a Met Database
- SOA Foundation Project Project convergence.

The Swift Project



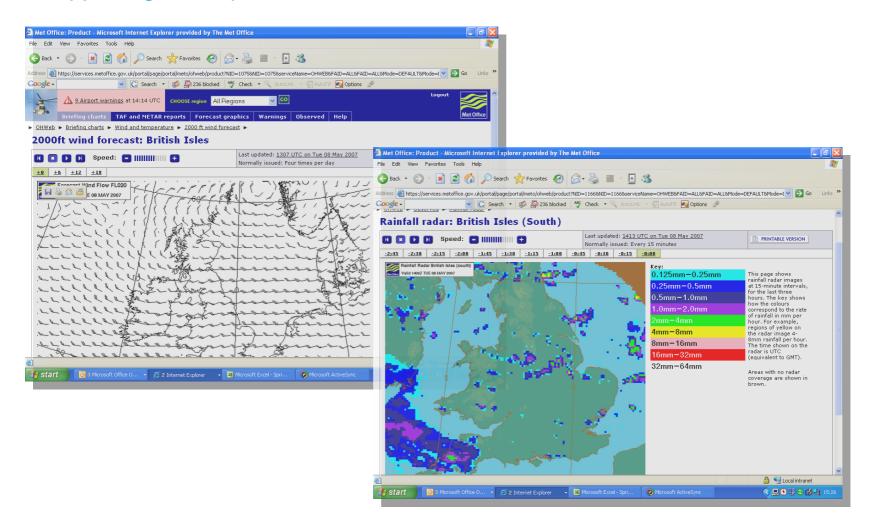
New Forecaster Workstation:



The MOMIDS 2G Project



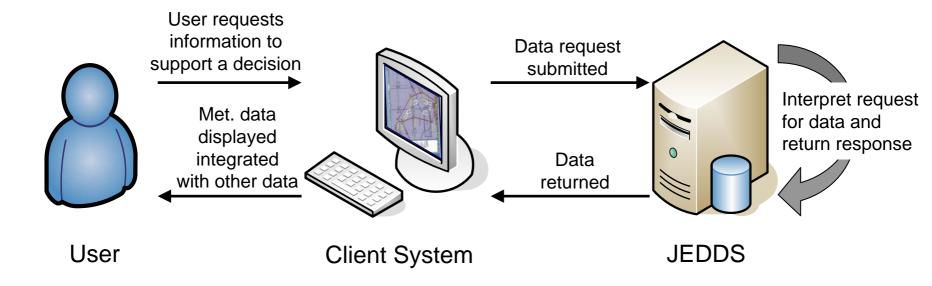
Supporting the Expert User:



The JEDDS Project



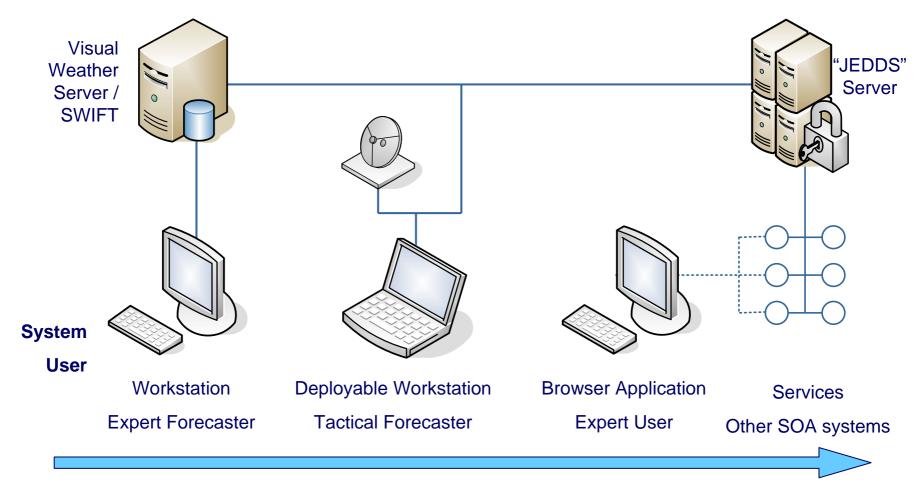
A Prototype Met Data Server utilising Web Services:



Future Systems



The Future Product Generation and Distribution System:



Increasing Reach and Integration – Decreasing functionality

Realising the Benefits



Advantages to the User:

- Interoperability through OGC Web Services
 Integration with existing systems using common standards
- Fusion with other data sources

Enabling the generation of products that includes contextual data, including other environmental information

Rapid prototyping and product generation
 Reducing cost and increasing flexibility and the potential to innovate.

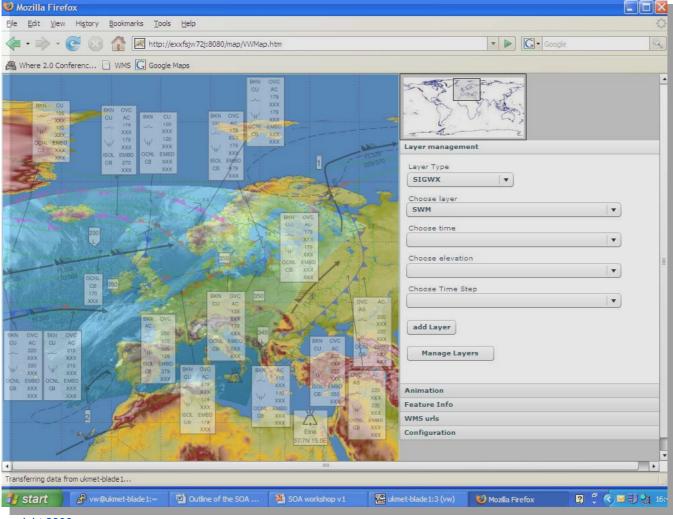
Flexible use of Bandwidth

Reducing Provides the right information to the right level of detail when and where ever the user needs it.

Under Development...



Watch this space...:



Thank you

Andy Kirkman andrew.kirkman@metoffice.gov.uk 01392 886590